Geoscience Services

Integrated E&P Studies E&P Software Support and Services Seismic Processing Consultancy/ Services Well Log Processing Consultancy/ Services

E&P Project Data Management

Make business critical decisions with the help of our experienced geoscientists and engineering consultants



GeoGraphix® is a registered trademark of Landmark Graphics Corporation. The LMKR Logo is the trademark of LMKR Holdings. LMKR Holdings is the exclusive world-wide licensor and distributor of GeoGraphix® software. GVERSE™ is a trademark of LMKR. All other trademarks belong to their respective owners.




Extensive domain knowledge coupled with industry-standard E&P software expertise enables us to deliver cost effective geoscience services to the upstream oil & gas sector and governments across the globe.

Our service delivery approach aims at facilitating E&P companies in boosting production and enhancing profitability by augmenting their operations through offshore or onsite support from our highly skilled pool of geoscientists.

It is our objective to enable you to lower the risk associated with key decision points in the oil & gas lifecycle and realize the full potential of your investments.

Geoscience Services

- Integrated E&P Studies
- <u>E&P Software Support and Services</u>
- Seismic Processing Consultancy/Services
- Well Log Processing Consultancy/Services
- <u>E&P Project Data Management</u>



Integrated E&P Studies

Enhance your reservoir knowledge with LMKR expertise of reservoir characterizations.

With our resource pool of highly skilled geoscientists and reservoir engineers we provide the complete basin and field level studies for conventional and unconventional resource identification and evaluation. For exploration, we help you to identify the sweet spots, hydrocarbon potential, leads & prospects for new exploration blocks and acreages.

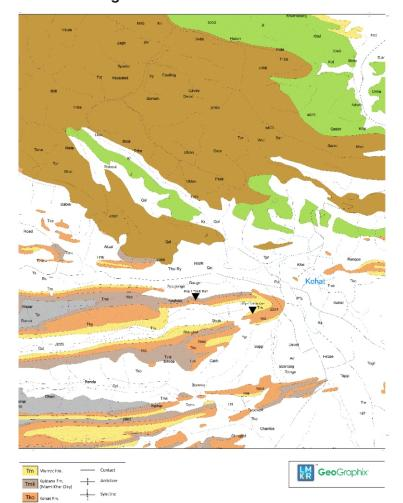
Our team of experienced geoscientists and reservoir engineers can also help you in reserves estimation, asset evaluation and reserves certification.

Our expertise in upstream disciplines are

ranging from surface geology to reservoir simulation, for details of each discipline please select the following links:

- Geological Field Studies/Mapping
- Petroleum System Modeling
- Petrophysical Interpretation
- <u>Seismic Interpretation</u>
- Reservoir Geophysics
- Integrated Reservoir Static Modeling and Mapping
- Well Planning
- Geo-Mechanics
- Field Development Plan
- Reservoir Management Plan
- Reservoir Simulation

Geological Field Studies/ Mapping: LMKR have expert team of structural geology and sedimentology, using the modern approach of remote sensing and GIS technologies we deliver the accurate results



with high quality/ resolution maps. LMKR's field geological studies and services offerings are as follows:

1:50000

- Determination of lateral & vertical extents and thickness of targeted shale, sandstone and carbonate units.
- Lithofacies description of shale, sand and carbonate units in any stratigraphic section
- Faults identification on surface
- Field stratigraphic log preparation using field observation

- Gross depositional maps
- Biostratigraphy using field observations
- Sedimentary structures identification and defining bedding patterns.
- Detailed petrography for the facies analysis to determine the paleo environments and provenance of different depositional units
- Prospect Identification using results of structural geology
- Seismic acquisition plan using results of structural geology

Petroleum System Modeling:

The ultimate goal is to determine the possible presence and extent of hydrocarbons and hydrocarbon-bearing rocks in a basin. We have expertise in Basin evaluation and can deliver high quality results in limited time frame. Using top of the line solutions for Petroleum System Modeling, LMKR offers

- Basin Classification and Structural
 Analysis
- Sequence Stratigraphy
- Depositional Environments
- Play fairway Analysis
- Common Risk Segment Mapping

Petrophysical Interpretation:


For the understanding of reservoir and its detailed characteristics, our expert Petrophysics team can help interpreting rock properties.

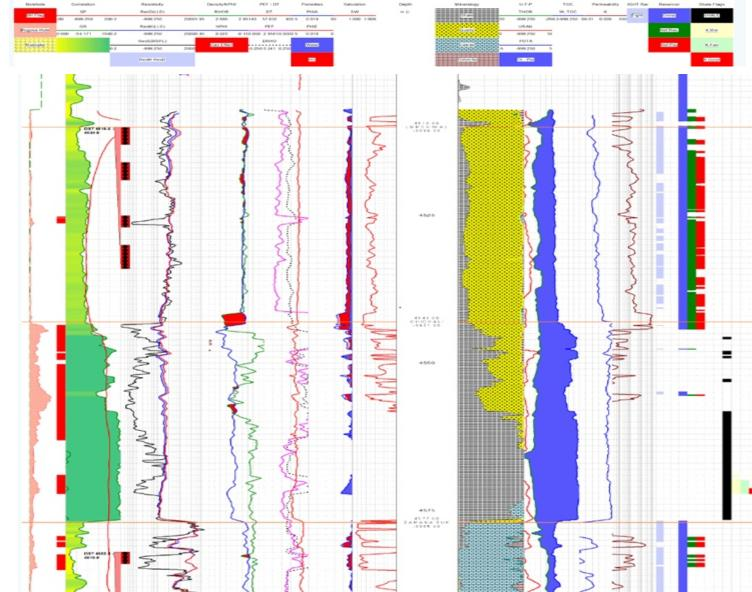
Our offerings under Petrophysical Interpretation services are as follows:

- Pre-job Planning and Acquisition Support
- Designing of logging programs to
 address formation evaluation challenges
- Tool combination plan for optimal data

quality, wellsite efficiency and safety

- Real-time support and QC of logging data and sample quality
- Standard Interpretation
- Detailed Formation Evaluation
- Log analysis of both carbonate and clastic rocks
- Quick look, Qualitative & Quantitative log interpretations, core calibration, pay zone identification and perforation interval selection
- Petrophysical analysis of unconventional reservoirs
- Interpretation of RFT/MDT data
- Integrated interpretation to determine field reserves





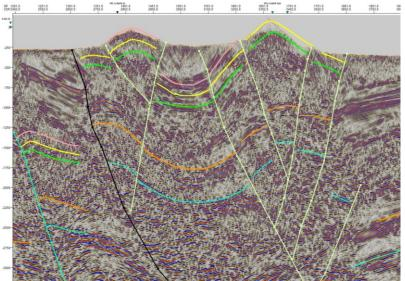
Seismic Interpretation:

The Seismic reflection interpretation usually consists of calculating the position of interfaces and identifying geologically concealed interfaces or sharp transition zones from seismic pulses return to the ground surface by reflection. The influence of varying geological conditions is eliminated along the profiles to transform the irregular recorded travel times into acceptable subsurface models. Using the industry leading software technologies LMKR's Seismic interpretation consultant group can help in

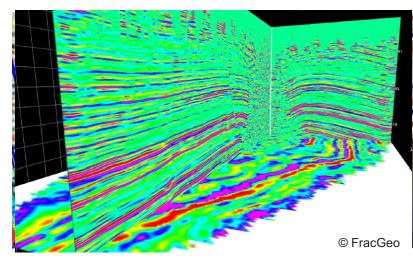
- Seismic survey designing, planning, parameters testing and QC of field operations
- 2D/3D seismic data processing, QC and parameters optimization

Advanced 2D/3D seismic interpretation and prospect generation in compressional and extensional regimes:

- Structural Interpretation (Two way time, Depth, Isochron, Isopach Maps)
- Fault Seal Analysis



- Structural Balancing & Restoration
- Velocity Modeling



- Attribute Analysis
- Synthetic Seismogram
- Depositional Facies Modeling
- Reserves Calculation
- Prospects Risking & Ranking

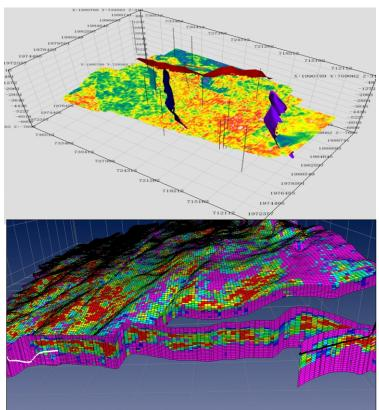
Reservoir Geophysics:

- Reservoir Characterization and Property
 Modeling
- Enhanced seismic resolution using advanced attribute analyses
- Stochastic High resolution post stack and pre stack elastic inversion
- Lithology constrained elastic inversion
- Reservoir parameters prediction over 3D
 volume
- Seismically Guided Geologic Modeling
 Using Neural Networks
- Seismically Guided Fracture Modeling Using Neural Networks

Integrated Reservoir Static Modeling and Mapping:

For decision making and finalizing the estimation of reserves, an integrated reservoir model is constructed known as "Static Reservoir Model".

With the team of experienced geoscientist and engineers LMKR offer services of integrated reservoir modeling by incorporating geological, geophysical,



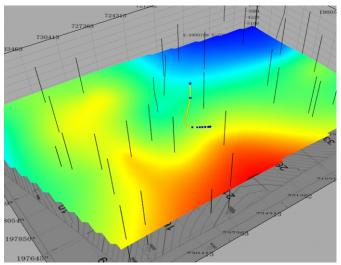
© FracGeo

petrophysical and Geomechanical information. The reservoir modeling and characterization results are used in field planning and management.

Well Planning:

Industry leading software LMKR GVERSE Planner allows multiple well planning to easily visualize geologic surfaces, quickly create surveys and geoprognosis reports. It provides geologists with the capabilities needed to accurately design proposed wells and rapidly make well completion decisions maximizing productivity. With the help of experienced geoscience and engineering consultants LMKR offers:

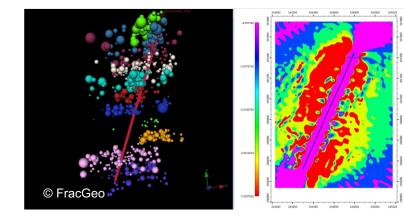
- Drilling workflow optimization to reduce Geological nonproductive time (GNPT).
- Pore Pressure prediction and Fracture
 Gradient Analysis
- Subsurface Drilling Hazard Analysis
- Reservoir Geomechanics



- Wellbore Stability and Broaching Analysis
- Wellbore Seismic Analysis
- Geosteering
- Real time monitoring

Geo-mechanics – (Fracture & Faults Modeling):

Geomechanical technologies focus on the estimation of subsurface properties affecting hydraulic fracturing including the



natural fractures and their complex interaction with regional stress and hydraulic fractures. This modeling uses new and fast computational tools that overcome the major limitations found in the existing software to accurately represent the physics of stimulation of fractured reservoirs. LMKR in collaboration with partners offer the following services around Geo-mechanics: **Geologic and Fracture Modeling**

- Seismically constrained geologic and fracture models
- Geomechanical Modeling
- Modeling the interaction between natural and hydraulic fractures
- Estimation of asymmetric half lengths
- Estimation of stimulated permeability and export to any simulator

Field Development Plan:

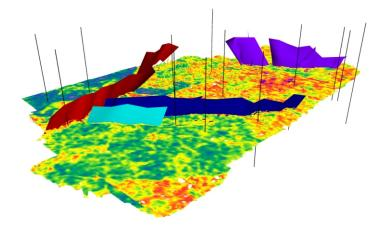
Based on the results of Geology, Geophysics and Geo-mechanics, LMKR has expertise to develop a detailed field development plan considering the following factors:

- Review and analyses of extraction technologies
- Implementation of best possible completion scenarios
- Calculation of estimated ultimate recovery by performing production profiling
- Combination of best possible infill drilling, proponent selection for optimized productions
- Number of wells to be drilled and production facility design
- Economic evaluation and analyses
- Risk factor identification and mitigation
 plan
- Filed Abandonment Plan

Reservoir Management Plan – (Production Optimization):

The usage of advanced inversion techniques enabled LMKR to estimate the changes in reservoir fluid saturation and pressure properties. This technique is useful to estimate the remaining hydrocarbon volumes and can help to optimize the production and recovery factor. Following are the offerings:

- Projected ultimate recoveries
- Producing rates oil, gas and water
- Reservoir Pressure management and monitoring
- Development well placement

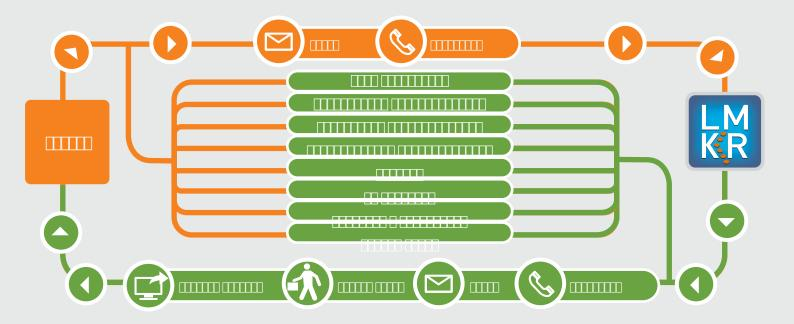


- Individual well and total field off take rate (Production rates)
- Determination of primary drive mechanism

Reservoir Simulation:

Reservoir simulation models are used in the development of new fields. Also, models are used in developed fields where production forecasts are needed to help make investment decisions and for reservoir management. For new fields, models may help development by identifying the number of wells required, the optimal completion of wells, the present and future needs for artificial lift, and the expected production of oil, water and gas.

LMKR has expertise of building dynamic reservoir model, history matching and running different simulation models. These models contribute to forecast the remaining reserves and economics analysis of the reservoir.



E&P Software Support and Services

Maximize the value of your E&P software investment using our onsite support consulting services in the following phases of the upstream oil and gas lifecycle:

G&G Exploration:

- System Admin Support available for the System Admin, software instalation, configuration and integration workflows.
- Geology Software support and consultancy for the basic to advanced level of geological interpretations workflows including petrophysical interpretation, well correlation and surface mapping
- Geophysics LMKR consulting services group can provide workflow support from basic to advanced level of seismic interpretation ranging from horizon and

fault interpretation to attribute analysis and inversion interpretation.

 Geo-mechanics - multivendor software support in the field of fracture modeling and Geo-mechanics

Reservoir Engineering and Management:

- LMKR's pool of consultants can help in static to dynamic modeling workflows using multi-vendor software
- Team of experience engineers can help in software workflows related to reservoir simulation, including history matching, upscaling etc.

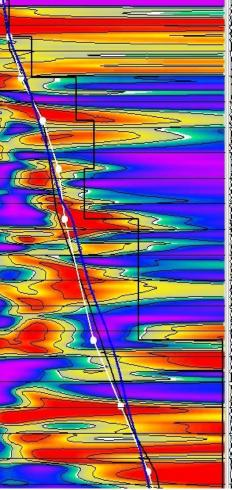
Drilling and completion:

 Our team of Consultants/Engineers experts in Landmark Application and workflow can help you in Well Planning, casing, cement design, drilling report customization, wellhead, wellbore and completion schematic, torque and drag analysis, hydraulic system design and tabular analysis.

Production surveillance and optimization:

Our Expert workflow consultants in Industry leading software can help you in

- Decline curve analysis and production forecasting
- PVT analysis and volumetric calculation



8	
Š.	
8	
	ERRAN SUBAN SUBAN SUBAN SUBAN SUBAN SUBAN SUBAN SUBAN
	Alexandra A
	. HELLING SERLENG SERLE
Contraction of the second s	
	- DESTATI DESTATI DESTATI DESTATI DESTATI VESTATI VESTATI DESTATI DESTATI DESTATI DESTATI
	Surren
Seconda (Anima) (Anis) Ani (Anima) (Anis) Anima (Anima) (Anis) Anima (Anima) (Anis)	

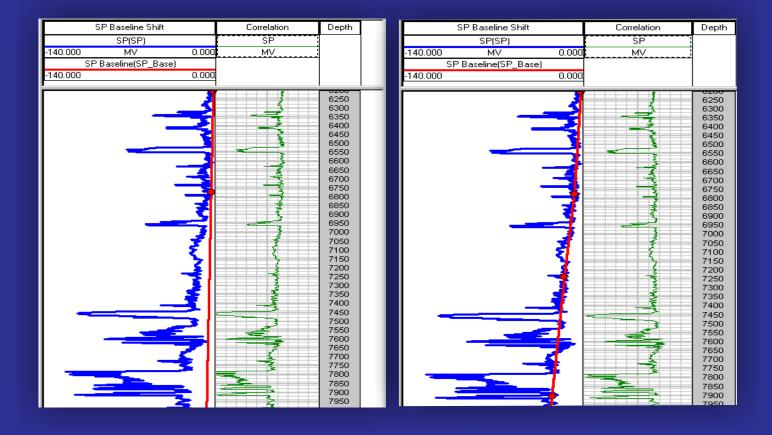
Seismic Processing Consultancy/Services

LMKR in collaboration with partners are offering vast seismic processing services. Supported by the resource pool with comprehensive experience in various geological settings and technology platforms, we provide 2D& 3D Seismic Data Acquisition, Processing/ Reprocessing and Field QC consulting services to E&P companies around the globe.

For 2D or 3D data acquired offshore or on land, our advanced imaging services include:

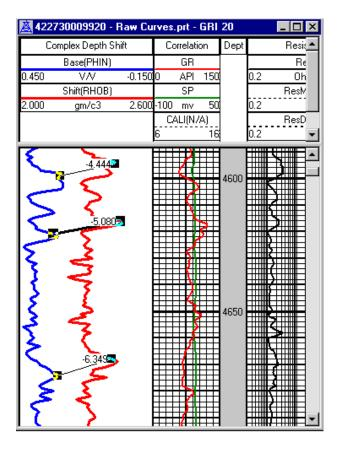
- Pre-stack time migration (PreSTM)
- Pre-stack depth migration (PreSDM)

- Reverse time migration (RTM)
- Velocity model building
- Real-time Model Morphing and Migration (RTM3)
- Tomography
- Waveform Inversion (FWI)
- AZIM and OVT PreSTM
- AVO/Inversion

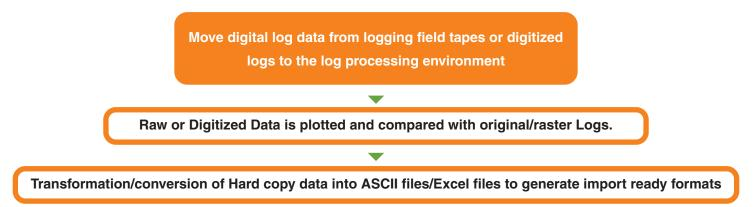


Well Log Processing Consultancy/Services

Integrated interpretation of any geological model requires cautious grounding and judicious use of Petrophysical logs and other well-derived data. At LMKR, we process and made your well data interpretation ready.



Customized approach in Well Log Processing according to your (client's) Needs



RAW Data Preparation	Edit Data Preparation	Composite/Hybrid Data preparation
Data completeness/QC Array Handling Unit Conversions File naming conventions Raw Data Set generation	Depth matching & shifting SP baseline shifting Elimination of invalid data Rescaling/patching/block editing Curve Normalization Environmental Corrections Core Data Generation Edit Data Set Generation	Unifying runs of same channels Unifying runs of different code channels Composite/Hybrid Data set generation

Preparation of an Audit Trail (processing Report) with each and every step applied during processing of well data.

Radical QA/QC services of LMKR to ensure and maintain quality in processing and procedures

Delivery of Final data in industry leading formats.

Collection of Data from Multiple Sources

Delivery of Finalized, QC and Verified Data to Client

Raw and/or Processed Data Loading

Project Database Management

Full Audit, Review & Quality control of all the Project Services

QC and/or Transformation

Detailed Data

Validation of all Data according to Client's Procedures

E&P Project Data Management

While upgrading your data management application, the need to ensure that your E&P data is migrated and managed in its new environment efficiently is pivotal. At LMKR, a pool of highly skilled geoscientists and engineers with a vendor neutral knowledge base enable us to provide E&P companies with scalable and cost effective E&P application data management services. Through onsite consulting or offsite support, we can migrate and manage your interpretation data/projects related to well, seismic, drilling, production, cultural and map data across a wide spectrum of multivendor E&P data management applications.

Contact

Malaysia

LMKR Asia SDN.BHD. 17-11 G-Tower, 199 Jalan Tun Razak, 50400 Kuala Lumpur, Malaysia Phone: +603.2300.8700

Mauritius

LMKR Holdings c/o Anex Management Services Ltd. Ebène Tower, 52 Cybercity, Ebène, Mauritius Phone: +230.467.3003 Fax: +230.454.7304

UAE - Dubai

LMKR Corporate Headquarters 207, Building 4, Gold and Diamond Park, Sheikh Zayed Road, Dubai, UAE, P.O.Box 62163. Phone: +971.4.3727.900 Fax: +971.4.3586.386

Pakistan

Geophysical & Data Management Technology Center LMK Resources Pakistan (Private) Limited 9th Floor, No 55-C, PTET/Ufone Tower, Jinnah Avenue, Islamabad, Pakistan Postal Code 44000 Phone: +92.51.111.101.101 Fax: +92.51.831.7933

United States – Houston

LMK Resources Inc. 6051 North Course Drive, Suite 300 Houston TX 77072 Phone: +1.281.495.5657 Fax: +1.281.879.7315

United States – Denver

LMK Resources Inc. 707, 17th Street Suite 4050 Denver, CO 80202 Phone: +1.303.996.2150 Fax: +1.303.996.2186

Canada

LMKR Canada Inc. TD CANADA TRUST TOWER 421 – 7th Avenue SW 30th Floor Calgary AB T2P 4K9 Canada

Trinidad

Trinidad LMKR Ltd. # 9 Warner Street, Newtown, Port-Of-Spain, Trinidad and Tobago Phone: +1.868.628.3150 Fax: +1.868.622.3003





Imkr.com/geoscience-services/

Founded in 1994, LMKR is a petroleum technology company with an extensive solutions portfolio that includes reservoir-centric interpretation, modeling and analytics software, mobile technology solutions, E&P data services as well as geoscience and information management consulting solutions - all focused towards lowering the risk associated with exploration and production of conventional and unconventional resource plays.